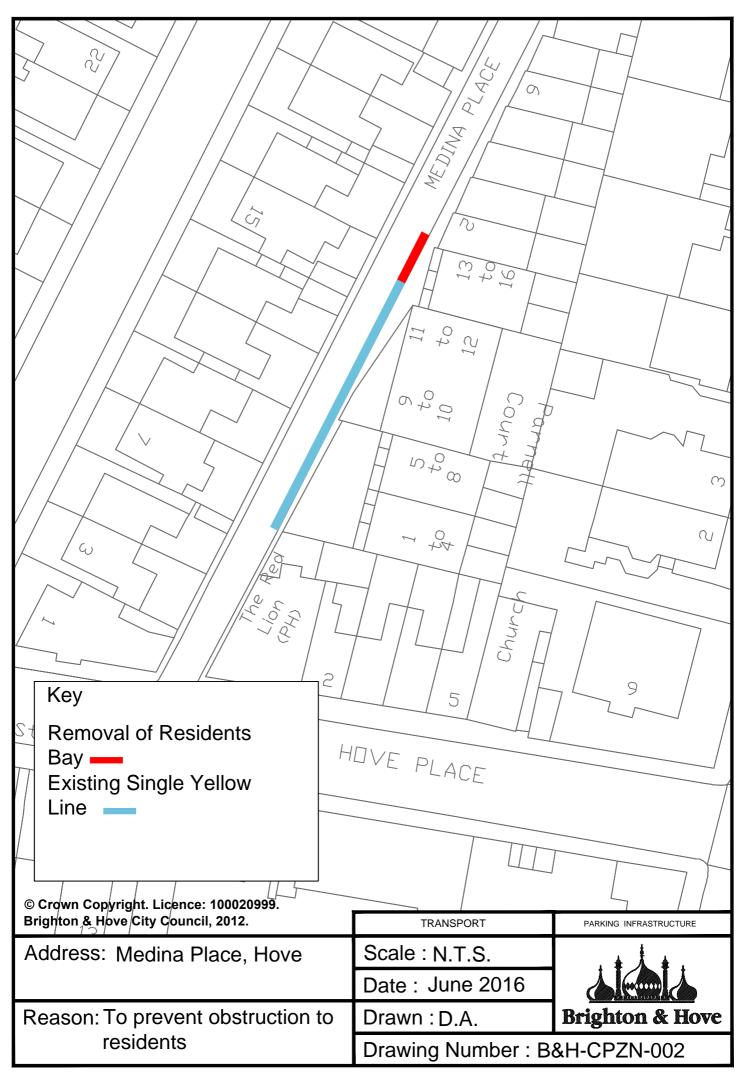
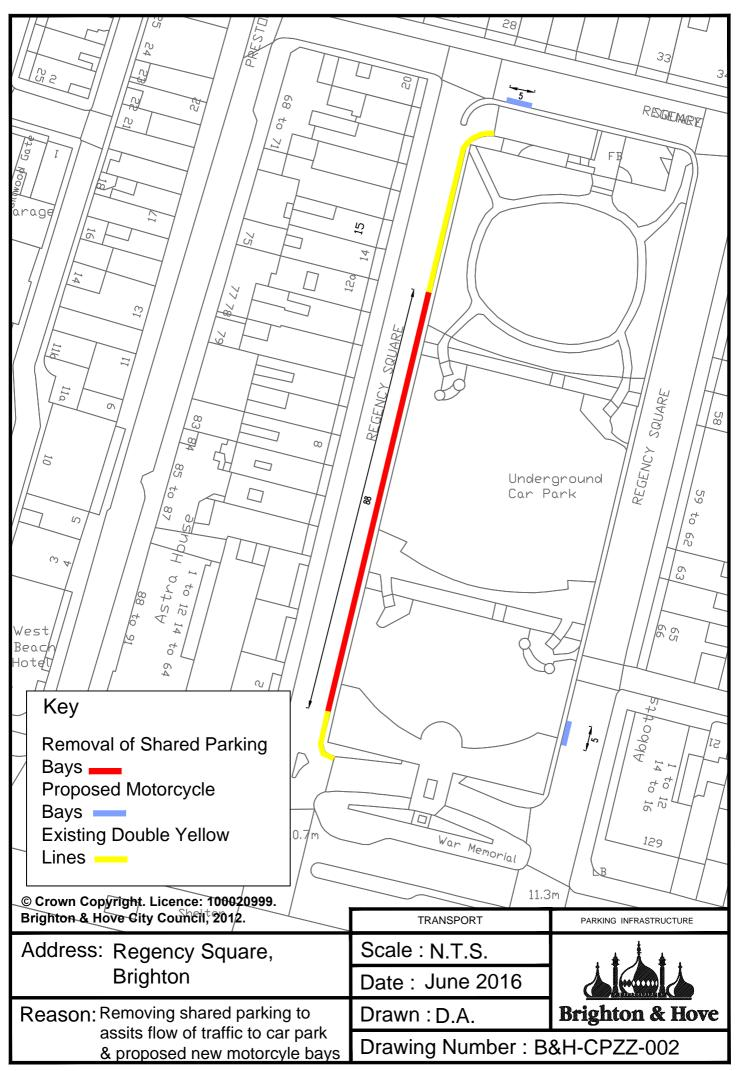
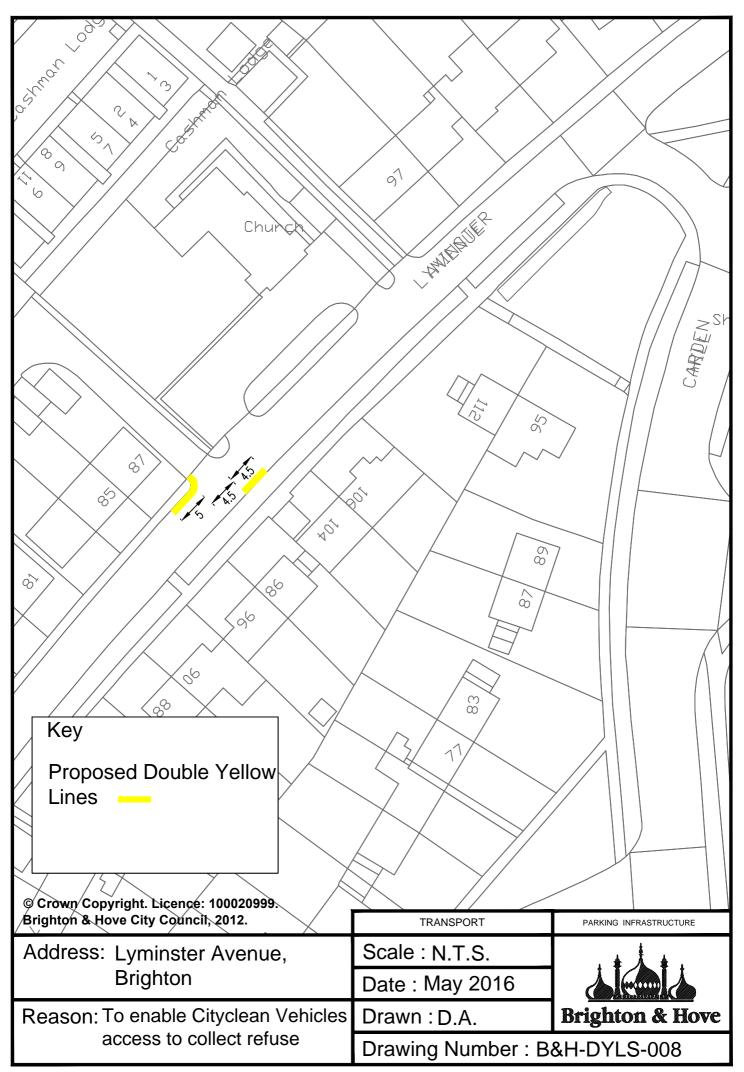
		M 4 15
	2	
TCB ROLD RELIGION		04
TCB CO		
		T for T T F
RDMAN VILLA3 , ero >>	No N	
	TELD PUR	
	Merten River And	
	$\langle \times \setminus \setminus \rangle \vee \langle \rangle$	Work
	×° / // / / /	
19.81	2	H
		1 to 4 The Old Chu
		15
plon provide the second secon		TT
	AT THE	ALAL
Key		
Relocation of Motorcycle bay	9.2m 50 + 1	3 7
Relocation of Car Club bay — Existing Shared Parking bays —	test.	
Existing Residents Parking bays		
© Crown Copyright. Licence: 100020999.	19.2 X	
Brighton & Hove City Council, 2012.	TRANSPORT	PARKING INFRASTRUCTURE
Address: Springfield Road,	Scale : N.T.S.	+ + + + +
Brighton	Date : June 2016	
Reason: Relocating motorcycle bay to a more suitable location	Drawn : D.A.	Brighton & Hove
	Drawing Number : B	&H-CPZ J-001





		QUARE	
		ANTRE	
		$\overline{\mathbf{N}}$	
4 98 98	RUSSELL SQUARE		
		$7 \frac{1}{\alpha}$	
	$\downarrow \downarrow \downarrow \vdash \vdash \vdash$		
		\rightarrow	
	3 2 1		
		000	
20 57	MARGAD		
	MARGARET'S H		
		PLACF	
Кеу			
Removal of Loading		CANNON	
Bay —	/ /		
) /	
© Crown Copyright. Licence: 100020999. Metropolo 1144/1////////////////////////////////			
Brighton & Hove City Council, 2012.	TRANSPORT	PARKING INFRASTRUCTURE	
Address: St Margaret's Place, Sca	TRANSPORT		
Address: St Margaret's Place, Sca		PARKING INFRASTRUCTURE	
Address: St Margaret's Place, Sca Brighton Date	le : N.T.S.	PARKING INFRASTRUCTURE	



	RUAU	
A) CHA	LKY RDAD	2
40.8m		
		F.
Pit / / /		
Pit 200		8
	$/$ \times $>$	
	\checkmark \land	45,7m
Кеу		
Proposed Double Yellow Lines		
Existing Double Yellow		
© Crown Copyright. Licence: 100020999. Brighton & Hove City Council, 2012.	TRANSPORT	PARKING INFRASTRUCTURE
Address: Mile Oak Road,	Scale : N.T.S.	
Portslade	Date : June 2016	
Reason: To prevent obstruction to	Drawn : D.A.	Brighton & Hove
all road users	Drawing Number : B&H-DYS-009	

